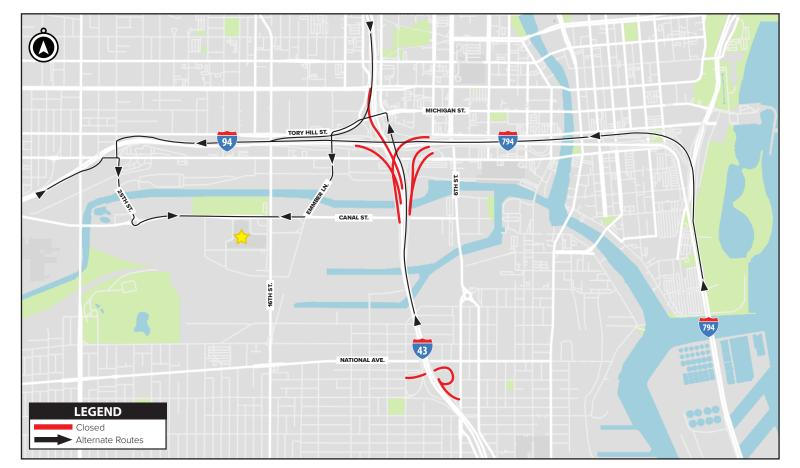
As part of the Valley Bridges & Marquette Interchange project, the following closures will be in place beginning early March through early May 2018:

- Eastbound I-94 to Southbound I-43 ramp closure
- Northbound I-43 to Eastbound I-794 ramp and Plankinton Avenue exit ramp closure
- Westbound I-794 to Southbound I-43 ramp closure
- Wisconsin Avenue entrance ramp to I-43 South closure
- National Avenue entrance ramps to I-43 North closure



# TO POTAWATOMI HOTEL & CASINO:

#### From the North:

• I-43 South to I-94 West. West on I-94 to 25th Street exit. Left (south) on 25th Street through the roundabout to Canal Street. Left (east) on Canal Street to Potawatomi Hotel & Casino on the right.

#### From the South:


- I-43 North to Michigan/10th Street exit. Left (west) on Michigan Street to Tory Hill Street. Continue west on Tory Hill Street to 13th Street to 13th Street. Left (south) on 13th Street to Emmber Lane. Continue south on Emmber Lane to Canal Street. Right (west) on Canal Street to Potawatomi Hotel & Casino on the left.
- I-794 West (northbound) to I-94 West. West on I-94 to 25th Street exit. Left (south) on 25th Street through the roundabout to Canal Street. Left (east) on Canal Street to Potawatomi Hotel & Casino on the right.

### From the East:

 I-794 North (west) to I-94 West. West on I-94 to 25th Street exit. Left (south) on 25th Street through the roundabout to Canal Street. Left (east) on Canal Street to Potawatomi Hotel & Casino on the right.

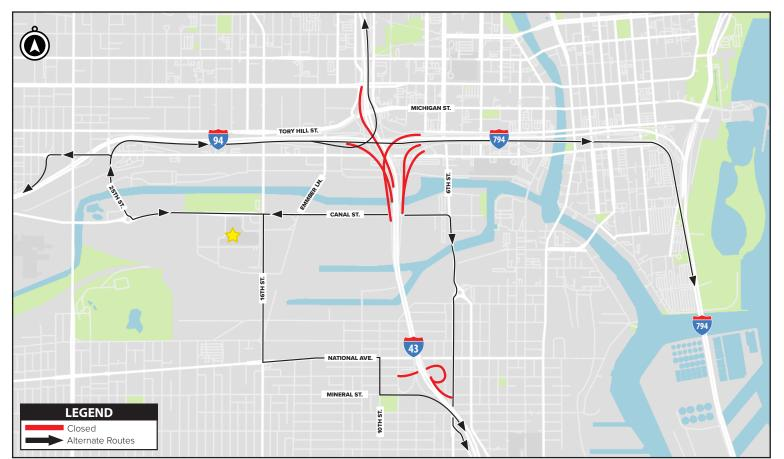
## From the West:

• I-94 East to 25th Street/St. Paul Avenue exit. Right (east) on St. Paul Avenue to 25th Street. Right (south) on 25th Street through the roundabout to Canal Street. East on Canal Street to Potawatomi Hotel & Casino on the right.



As part of the Valley Bridges & Marquette Interchange project, the following closures will be in place beginning early March through early May 2018:

- Eastbound I-94 to Southbound I-43 ramp closure
- Northbound I-43 to Eastbound I-794 ramp and Plankinton Avenue exit ramp closure
- Westbound I-794 to Southbound I-43 ramp closure
- Wisconsin Avenue entrance ramp to I-43 South closure
- National Avenue entrance ramps to 1-43 North closure



## FROM POTAWATOMI HOTEL & CASINO:

### To the North:

• West on Canal Street through the roundabout to 25th Street. North on 25th Street to I-94 East entrance ramp on right. East on I-94 to I-43 North.

### To the South:

- East on Canal Street to 6th Street. Right (south) on 6th Street to I-43 South entrance ramp ahead.
- South on 16th Street to National Avenue. Left (east) on National Avenue to 10th Street. Right (south) on 10th Street to Mineral Street. Left (east) on Mineral Street to I-43 South entrance ramp ahead.
- West on Canal Street through the roundabout to 25th Street. Right (north) on 25th Street to I-94 East entrance ramp on right. East on I-94 to I-794 East (southbound).

#### To the East:

West on Canal Street through the roundabout to 25th Street. Right (north) on 25th Street to I-94 East entrance ramp on right. East on I-94 to I-794 East.

#### To the West:

West on Canal Street through the roundabout to 25th Street. Right (north) on 25th Street to St. Paul Avenue. Left (west) on St. Paul Avenue to I-94
West entrance ramp on left.